Exploring Iran

The Photography of Erich F. Schmidt, 1930–1940



Introduction

his cd-rom includes additional images to those printed in the book—from the Archives of the University Museum, to reveal a more expansive panorama of the people and places Schmidt and his teams visited, and images (Figures 81-88) kindly shared by Erika Schmidt, Erich Schmidt's daughter, to provide a glimpse of Schmidt in his family surroundings during his post-field era.

The captions give general information about the photographs, taken directly from the card files in the Museum's Archives, except in a few instances where dates and geographic locations for towns have been added by Ayşe Gürsan-Salzmann.

No photographs may be reproduced without written consent of the rights holders.




Figure 1 Woman exiting the old city gate of the Damghan citadel. Neg. #80957. July 1931.




Figure 2 Damghan citadel test dig. Note drying mudbricks stacked by the villagers for use in new structures. Neg. #82543. June 1931.




Figure 3 "Goat mother" nursing the pet gazelle. Neg. #83381. July 1932.




Figure 4 Excavations at Damghan citadel during early morning roll-call by Schmidt. Neg. #82759. August 1931.



Figure 5 An efficient system of transporting excavated earth, with wagons on railroad tracks. Neg. #83058. November 1931.

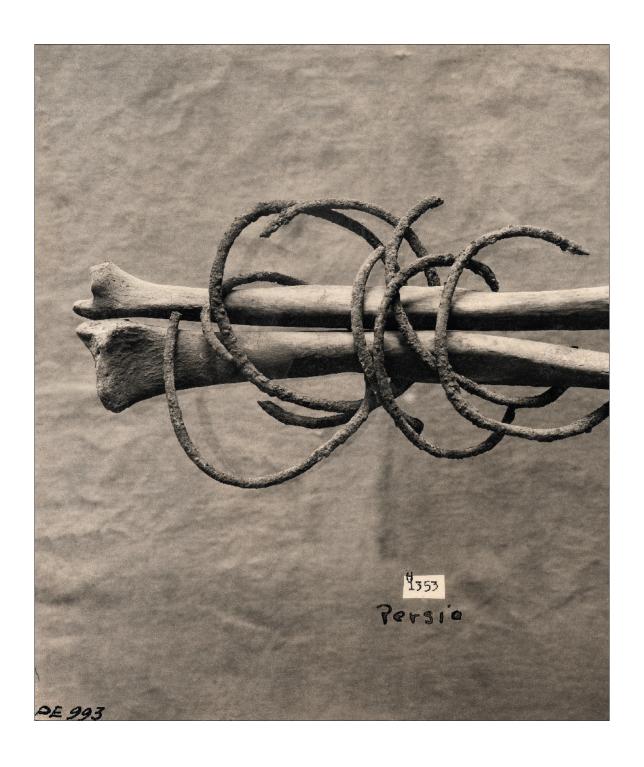


Figure 6 Copper bracelets still intact on the arm bones of the "dancer," c. 2000 BC. Neg. #84688. December 1931.



Figure 7 A Scarecrow, cow's skull, Damghan. Neg. #83373. July 1932.




Figure 8 "Going home," a pen-and-ink drawing by the Project's artist/draftsman Ivan Gerasimoff. Neg. #85414. 1933.




Figure 9 Phallic symbol at road near the edge of Khuzistan plain in western Iran. Neg. #83406. March 1932.




Figure 10. Close-up of phallic symbol at road near the edge of Khuzistan plain in western Iran. March 1932.



Figure 11 Cemetery near the city of Shiraz, southern Iran. The lion-shaped Seljuk tombstones in the foreground are dated c. 10th century AD. Neg. #83452. March 1932.



Figure 12 Mary-Helen Warden Schmidt. 1935.



Figure 13 View of the ruined bridge, dated AD 985 across the Kashgam River. Neg.#83400, March 1932.



Figure 14 View of the ruined bridge, dated AD 985 across the Kashgam River. Neg.#83400, March 1932.




Figure 15 View of the ruined bridge, dated AD 985 across the Kashgam River. Neg.#83400, March 1932.




Figure 16 Modern tunnel across the Kashgam River. Neg.#83400, March 1932.



Figure 17 Threshing wheat with poles, a more primitive technology than the use of a threshing board. Neg. #83375. July 1932.



Figure 18 Harvesting wheat manually, with a sickle, near Damghan. Neg. #83374C. July 1932.



Figure 19 Mat maker in bazaar near Damghan. Neg. #83079. November 1931.



Figure 20a Minaret at Islamic site, Tari-Khaneh (House of God) excavations, near Damghan. 1932.




Figure 20b Minaret and inscription at Islamic site, Tari-Khaneh (House of God) excavations, near Damghan. 1932.



Figure 21a Fortified citadel of Hassanabad and recently deserted remains of mudbrick village, c. 32 km south of Damghan. Neg. #82504. July 1931.




Figure 21b Fortified citadel of Hassanabad and recently deserted remains of mudbrick village, c. 32 km south of Damghan. Neg. #82504. July 1931.



Figure 22 Visitors from Teheran to Tepe Hissar during a sightseeing trip: Mrs. Streeper, the American Consul's wife, between Mr. Upton (left) and Arthur Richards, American Vice-Consul. Neg. #85318. November 1932.




Figure 23 Woman walking toward the entrance to bazaar, Dizful, Khuzistan province. 1935.




Figure 24 Darvazah-i-Qur'an (Koran Gate) in the Tang-i-Allahu Akbar (Defile of Allah the Most Great), Shiraz. Neg. #83460. April 1932.




Figure 25 Luristan, the expedition group exploring sites en route to the Neyaleh-Saimarrah River valley. 1935.



Figure 26 Migrating nomads "iliats," Qashgai people, from Bushire to Shiraz. Neg. #83435B. March 1932.



Figure 27 People of Damghan. 1932.




Figure 28a One of the Shah's palaces and its garden in Shimran, outskirts of Teheran.




Figure 28b One of the Shah's palaces and its garden in Shimran, outskirts of Teheran.




Figure 29 Cyrus Baldridge sketching natives. Neg. #83362. July 1932.



Figure 30 Tepe Hissar workmen, sketched by Cyrus Baldridge, Damghan. July 1932.




Figure 31 Maidan Mosque, Baghdad. Neg. #101208. January 1931.



Figure 32 Teheran-Semnan road; donkeys carrying poplar trunks. Neg. #82577. June 1931.



Figure 33 Tower of Silence (taken from above), Rayy, Chashma-Ali (Spring of Ali) mound in background. Neg. #80929. June 1931.



Figure 34 The sacred precinct: tomb tower of Ghazan Khan (AD 1300), mausoleum of Bustam Mirza and Kazim (with conical dome), Damghan. Neg. #82561-67. July 1931.




Figure 35 Islamic caravanserai northwest of Tepe Hissar. Neg. #83063A. November 1931.



Figure 36 Private Muslim graves near the Tomb of Zobaidah (wife of Harun al-Rashid), Baghdad. Neg. #101210. January 1931.




Figure 37 Drying rugs in Cheshmeh-Ali (Spring of Ali) near Teheran. Neg. #83697B. Summer 1932.




Figure 38 Tomb tower of Ghazan Khan (c. AD 1300). Neg. #82582-86, Bustam. July 1931.



Figure 39 Truck stuck in low dunes during a trip to Fara–Warka (Uruk). February 1931.



Figure 40 Cylinder seal, c. 1000-900 BC, from Sorkh-I Dumi excavations, Luristan. 1935.



Figure 41 Tomb of Fatimah (sister of Imam Riza), Qumm, Iran. Neg. #83390. March 1932.




Figure 42 Masjid-I Shah, interior details of dome and tile work, Isfahan. Neg. #83490D. April 1932.




Figure 43 Arab food vendors in street, Baghdad. Neg. #101234. January 1931.




Figure 44 Erskine White and Erich Schmidt cleaning a burial at Fara. Neg. #101367. February 1931.